



Key Map Showing Current Site Views



View from southwest corner of Court House block towards City Hall



View from midpoint of City Hall block west towards Hall Hotel





LEGEND

R

RESIDENTIAL



FORMERLY DEVELOPED RETAIL/BUSINESSES



→ DRAINAGE PATTERNS



QUIETER ROADS



■ BUSIEST ROADS



DEMOLISHED BUILDINGS



PARKING

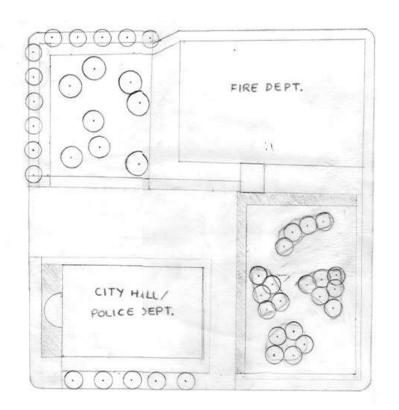


CURRENT MEMORIAL SITE

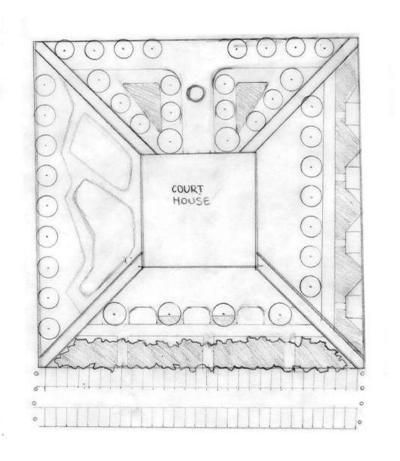



1916 SANBORN MAP FORMER RETAIL

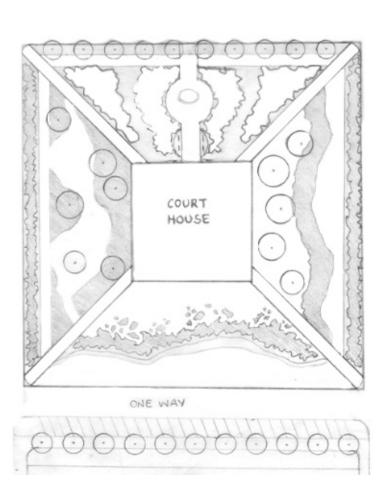
City Hall Square Variations




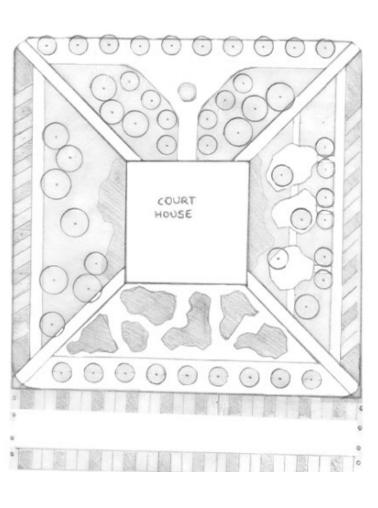












Community Feedback

Recurring themes:

- Needs to include lots of efficient parking
- Trees and vegetation
- Outdoor Gathering Areas
- Rebuild the original Graves County Court House before the additions
- Pedestrian-friendly movement
- Build up the surrounding areas
- Show the history of the site and the town



Take Aways:
Grand formal entry, pollinator gardens



Take Aways:

Social stairs, overhead structures, multi-use parking, night-life friendly spaces



Take Aways:

Naturalized plantings, wetland gardens, cafe style seating



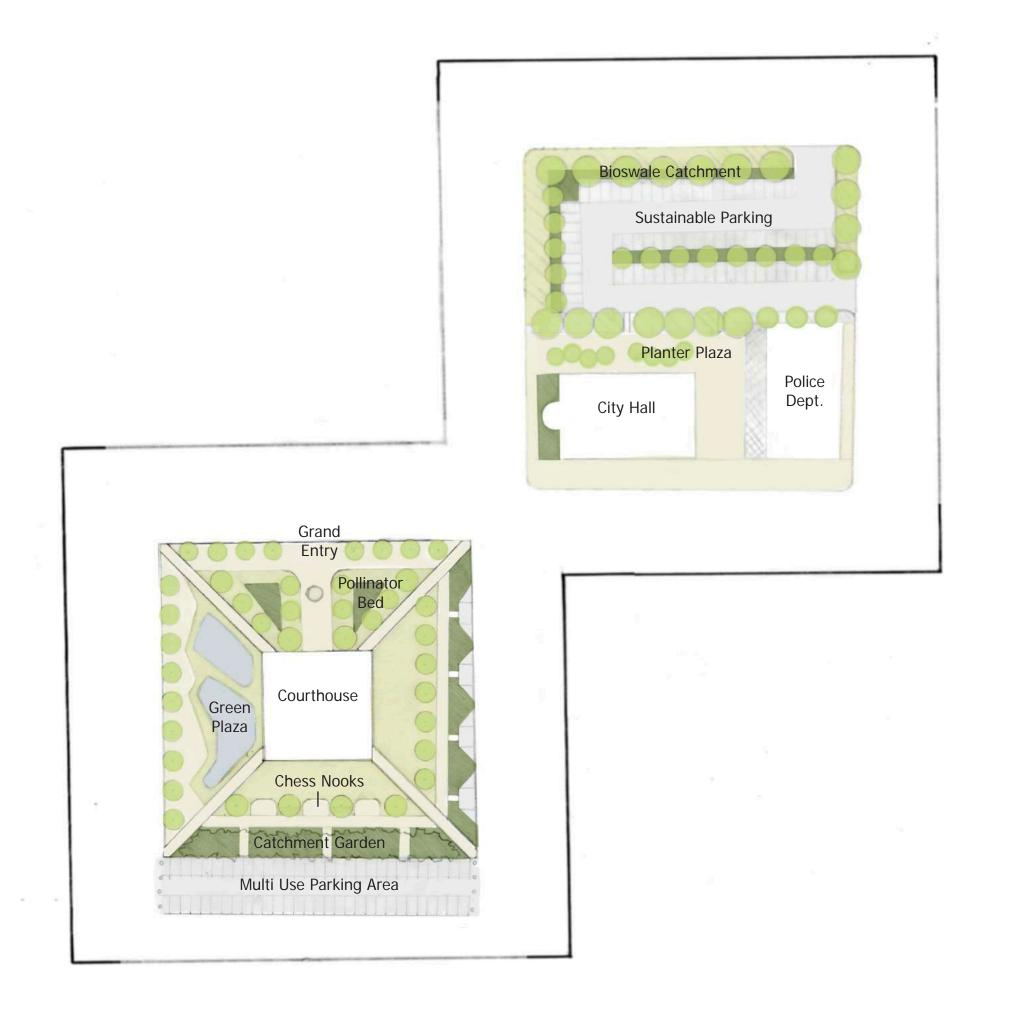
Take Aways:

Green plazas, memorial, shaded seating areas

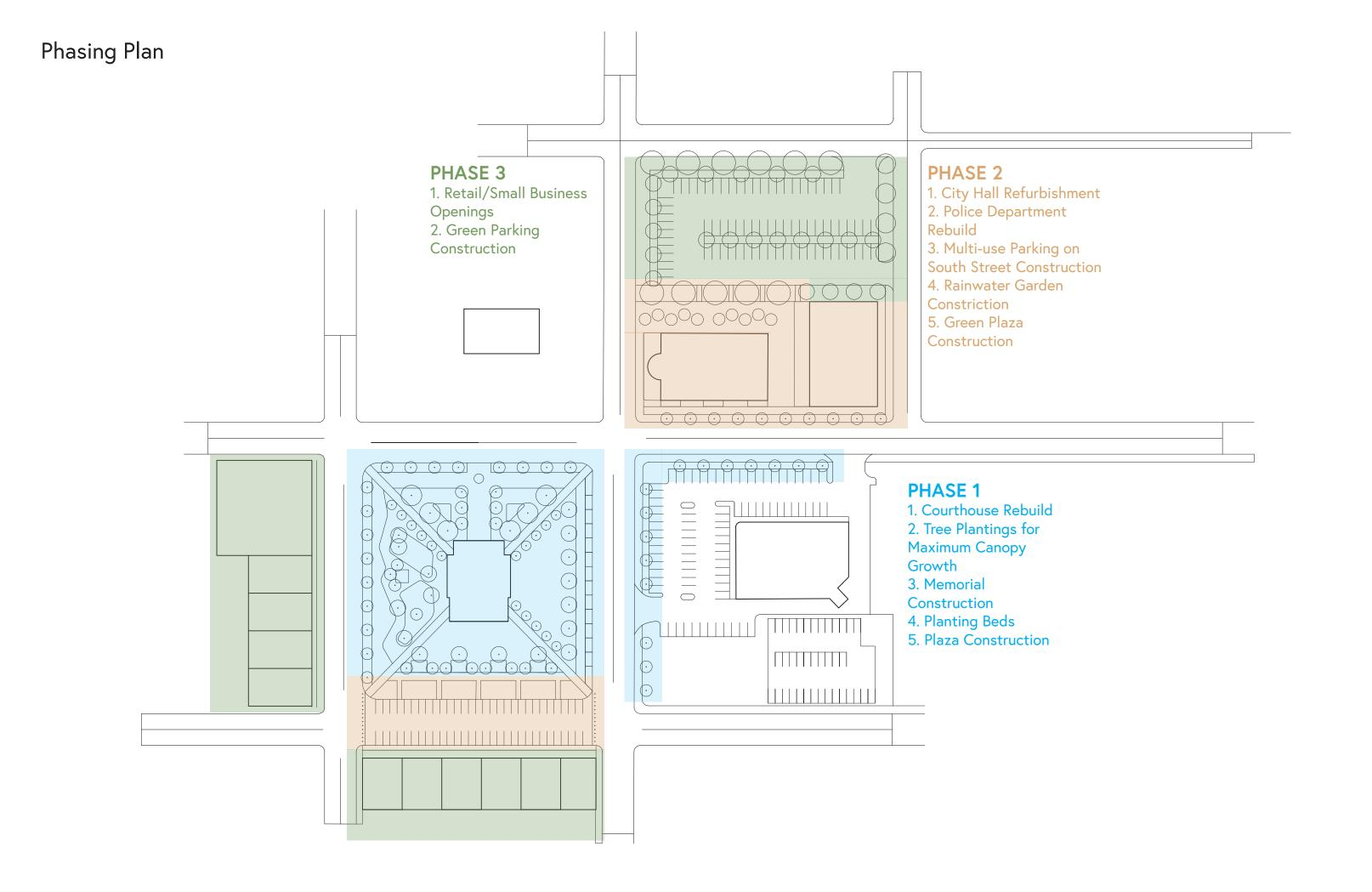


Take Aways:

Oversized chess and checkers, large social seating options







Wetland Plants

Tree Palette

Pollinator Plants



Sweetflag





American Sycamore



Bur Oak



Eastern Red Cedar



Butterfly Milkweed



Black Eyed Susan







Ninebark



Common Linden



Pin Oak



Kousa Dogwood



Coneflower



Joe Pye Weed



Red Maple



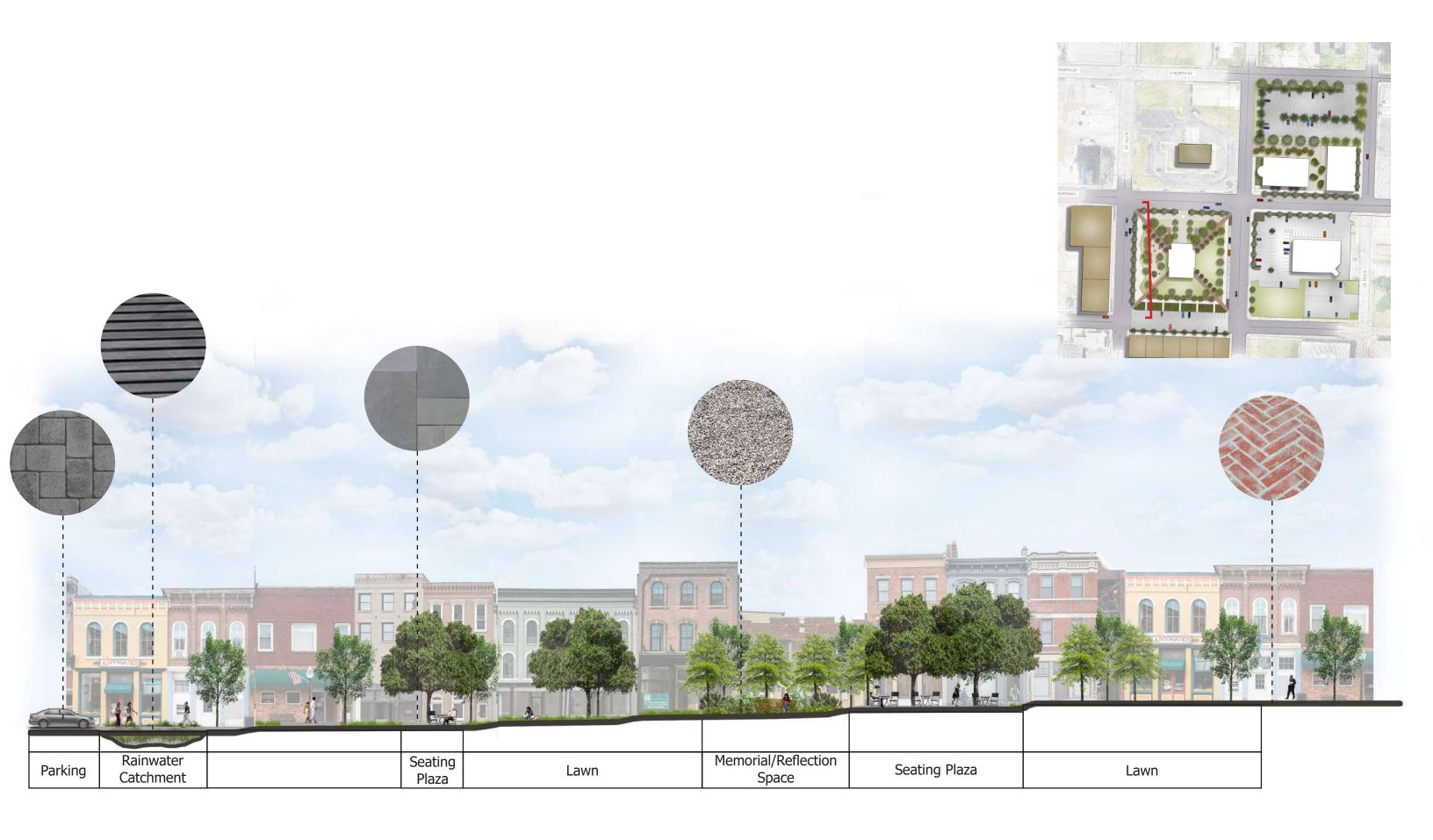
River Birch



Eastern Redbud



New England Aster







City Hall and Police Station Enlargement





Court Square Enlargement



Multi-Use Parking and Event Space

Sustainable Parking Lot







