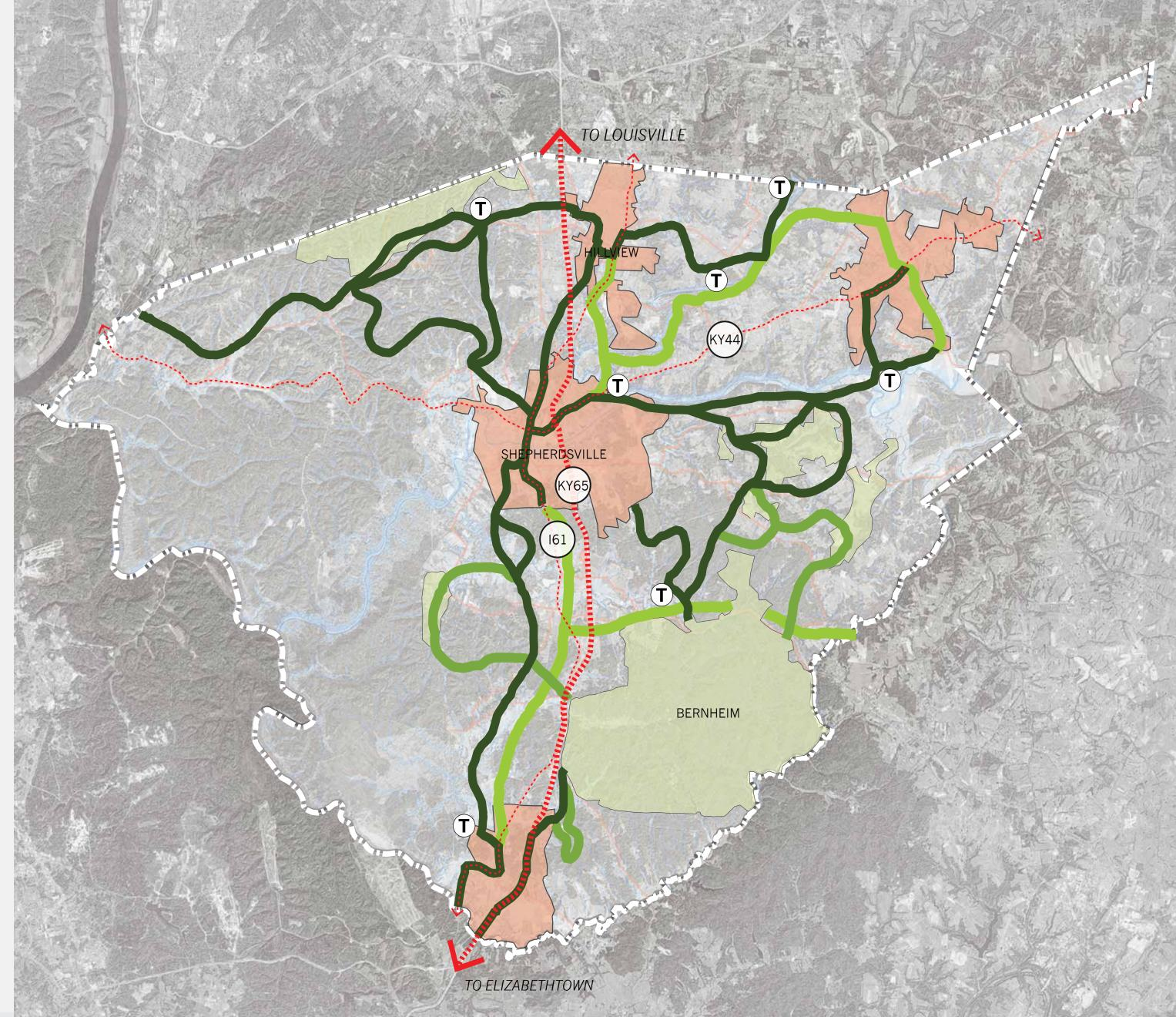


This project provides a system that unites Bullitt County's prime elements: natural features, urban cores, and cultural resources.

While incorporating new programs into the system such as water management strategies, educational nodes, and nature trails, the design maximizes exposure to existing natural features and urban cores.

The concept of providing a common element for the different communities to share reinforces the county's identity as an activity hub. Because of the county's geographic features, we are able to take advantage of the existing natural components and reintroduce it to the



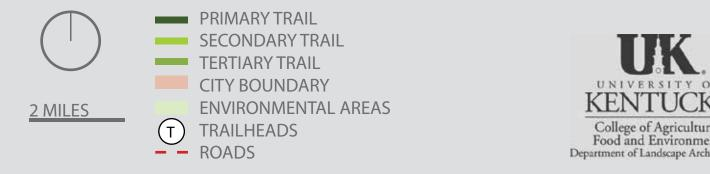
# THE COMMON ELEMENT

## BULLITT COUNTY | KENTUCKY

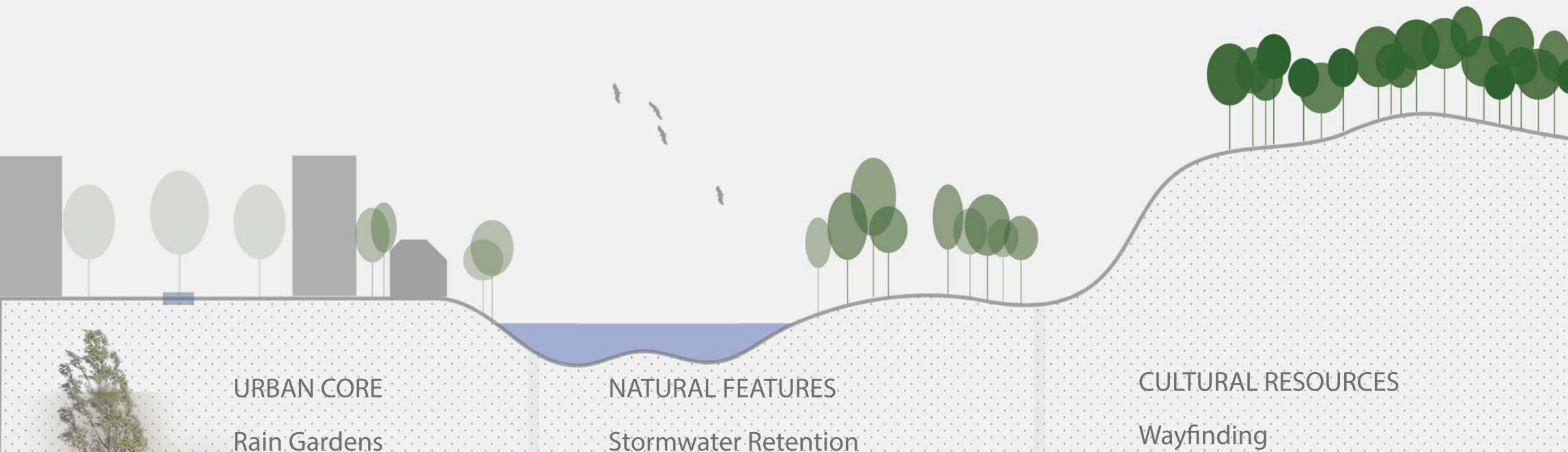
#### COMMON

ELEMENT

'a piece of open land for public use' 'a natural habitat, sphere of activity, environment, etc.'



#### Hannah McClure | Achan Sookying | Nathan Wright



 Streetscape Mixed-use Infills
 Environmental Preservation Natural Trails
 Educational Interaction Environmental Systems

 +Open Areas
 +Providing Knowledge Environmental Protection

 Image: Comparison of Comparison

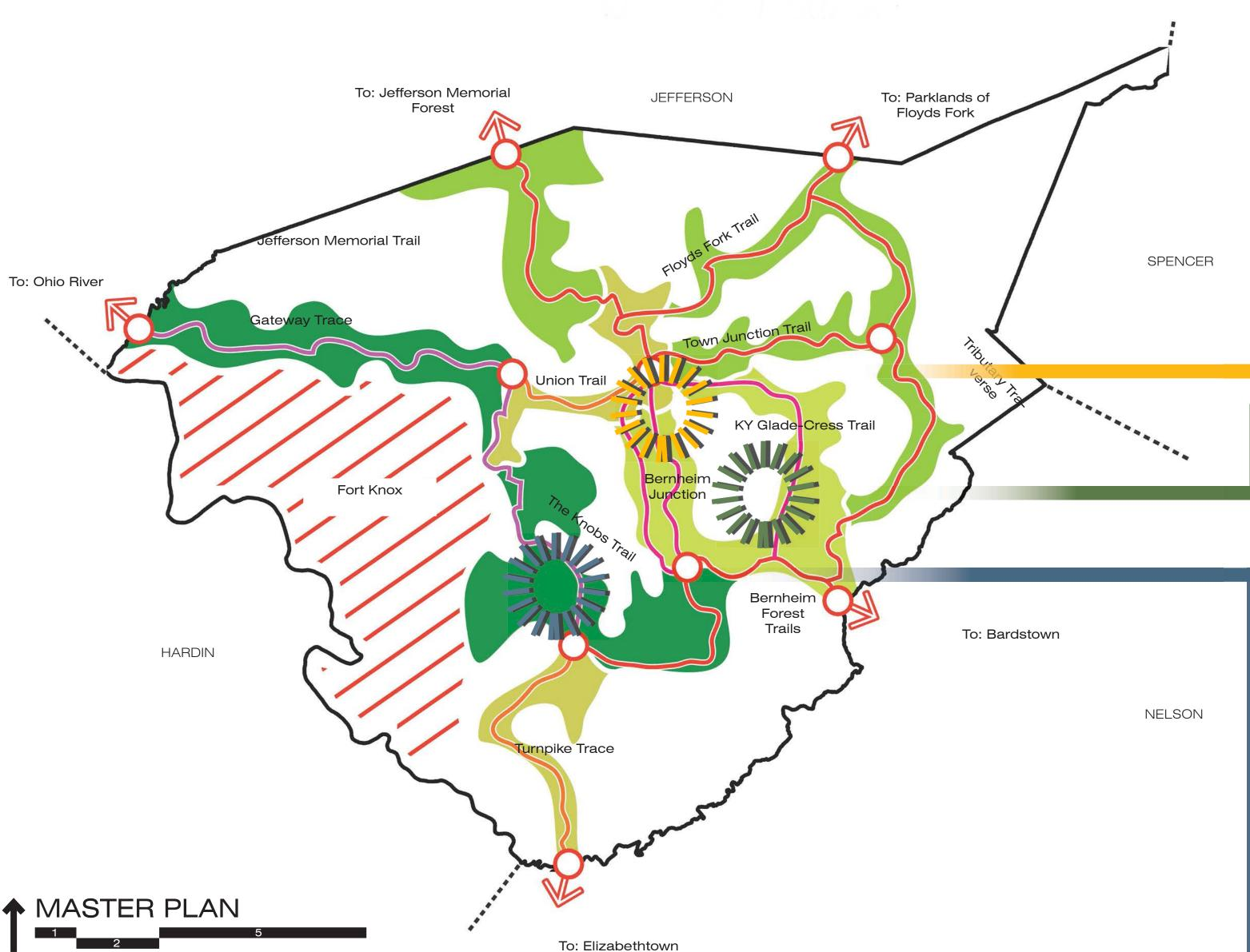


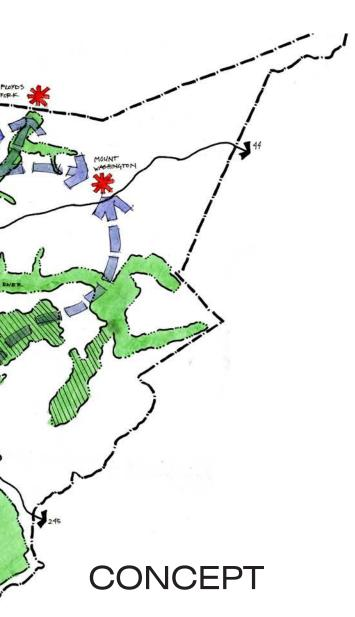
**IMPROVING THE HEALTH** OF

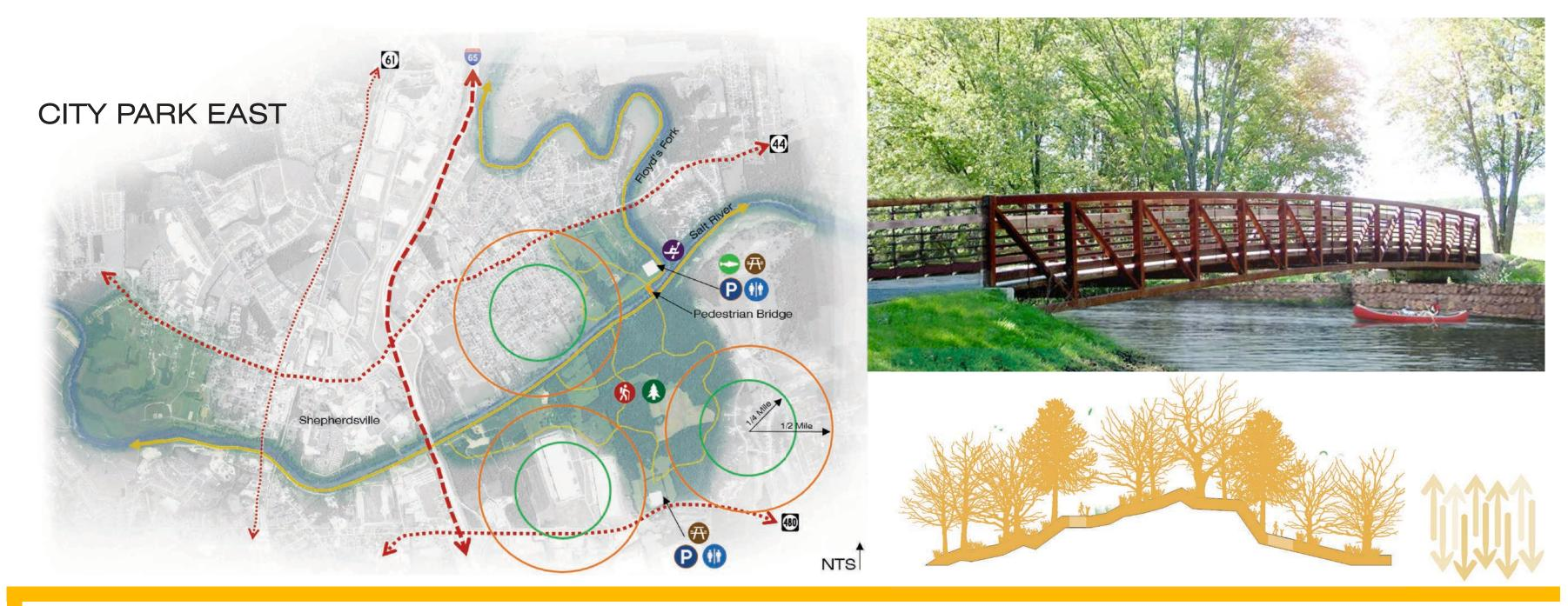
### NATURE COMMUNITY PEOPLE

IN BULLITT COUNTY THROUGH

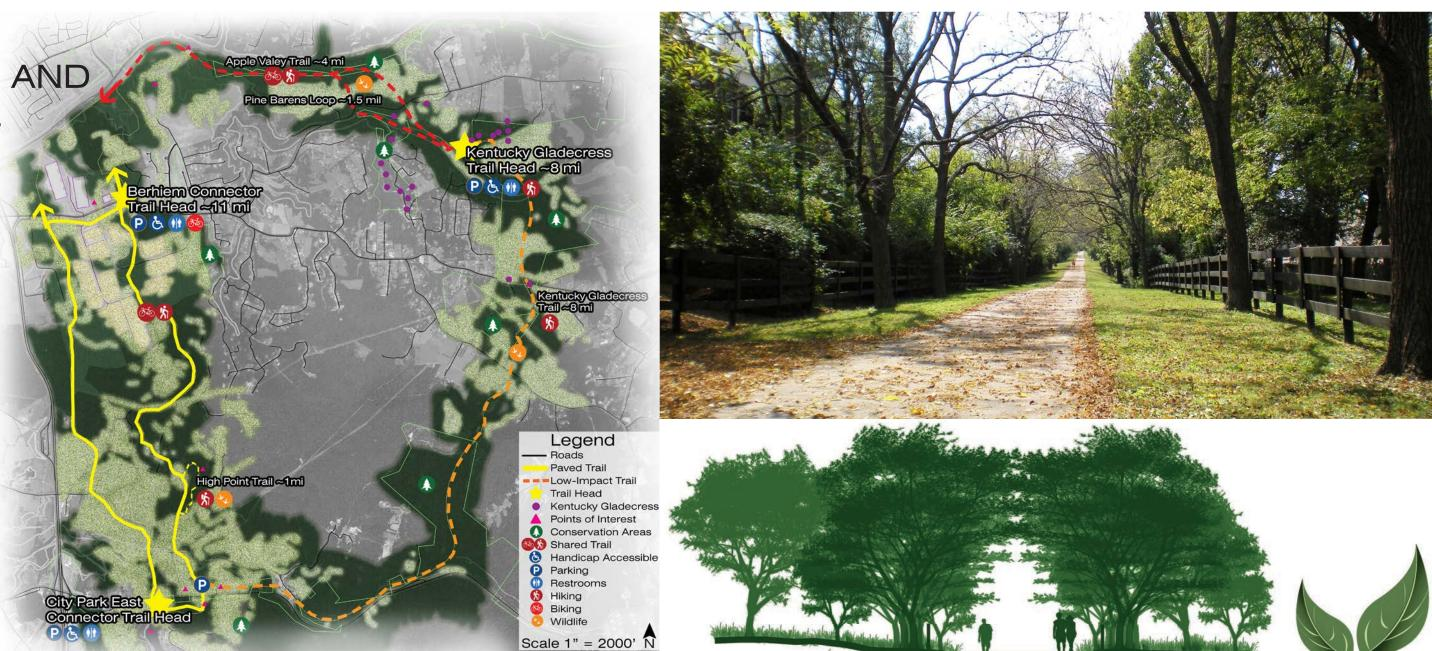
### PRESERVATION CONNECTIONS **FITNESS**







### HABITAT HEALTH AND **TEACHING TRAIL**



### THE KNOBS ADVENTURE AND RECREATION AREA

University of Kentucky College of Agriculture, Food and Environment Department of Landscape Architecture Jeff Embree | Keenan Palmer | Deveri Walker Jeff Embree | Keenan Palmer | Deveri Walker

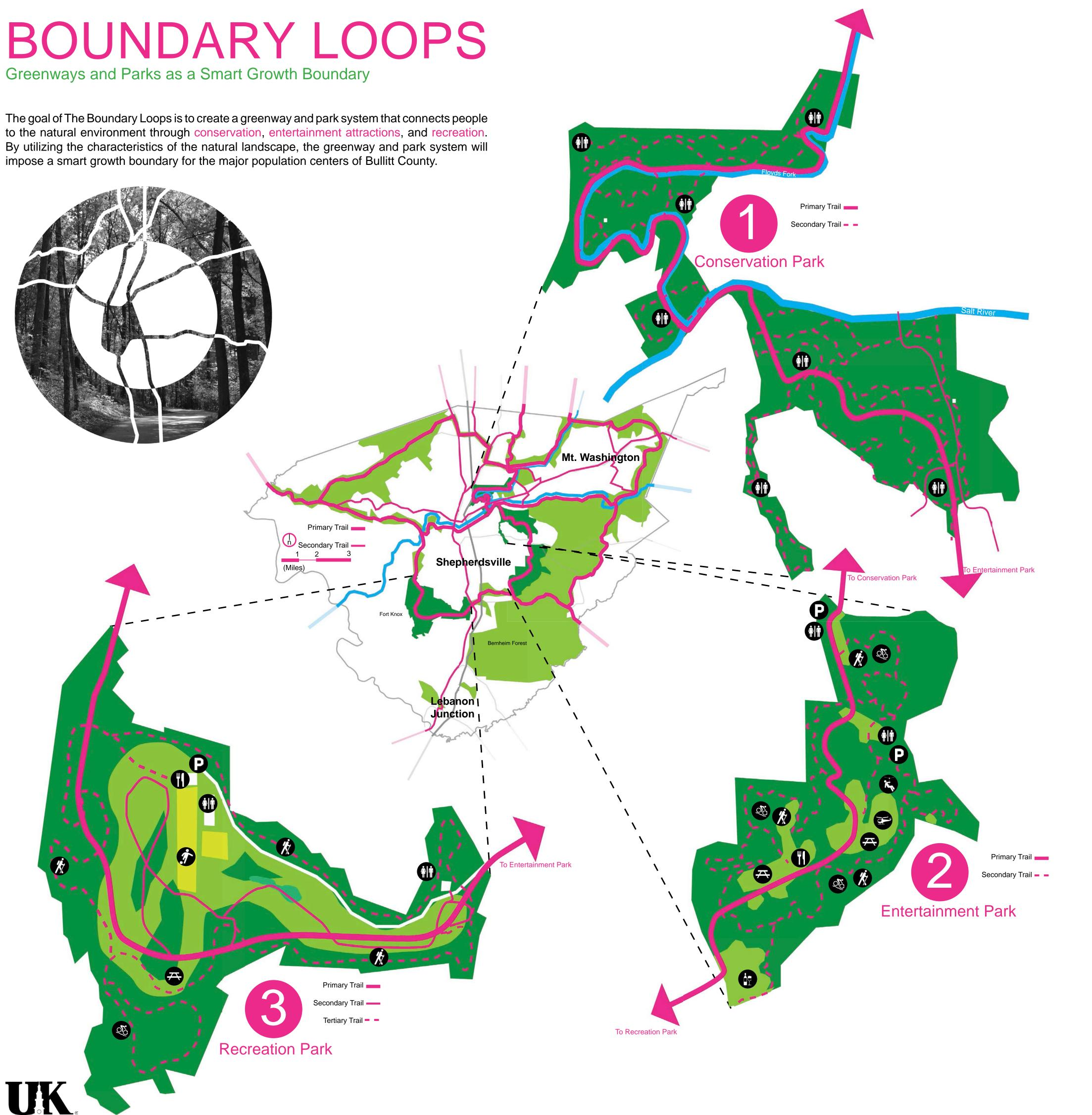






## **BOUNDARY LOOPS** Greenways and Parks as a Smart Growth Boundary

The goal of The Boundary Loops is to create a greenway and park system that connects people to the natural environment through conservation, entertainment attractions, and recreation. By utilizing the characteristics of the natural landscape, the greenway and park system will




University of Kentucky - College of Agriculture, Food, and Environment - Department of Landscape Architecture

Helicopter Tours









Proposed Roadway and Trail



**2**- Entertainment Park





Biking Trails and Zip Line



### **3**- Recreation Park



Primary Trail and Recreation Field



# Bullitt's Barrel Run

#### Nolan Stone, Jonny Wehmer, Austin Sauer

#### Introduction

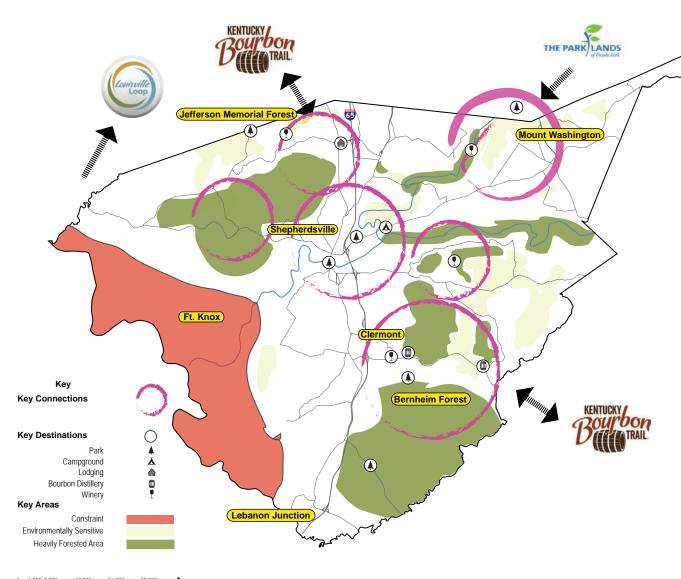
Bullitt's Barrel Run master plan is a series of three trails that connect different areas of Bullitt County to one another. Each trail utilizes specific features along the trail based on location and what key destinations the trail leads to. Overall, these features relate to one another and allow for all three trails to join as one large greenway. This greenway and its trails can then be expanded to surrounding trails and greenways outside of Bullitt County. This county is home to wineries and distilleries that created a tourist attraction which led to the creation of a trail that will better suit an increase in tourism with Bullitt's Barrel Run greenway.

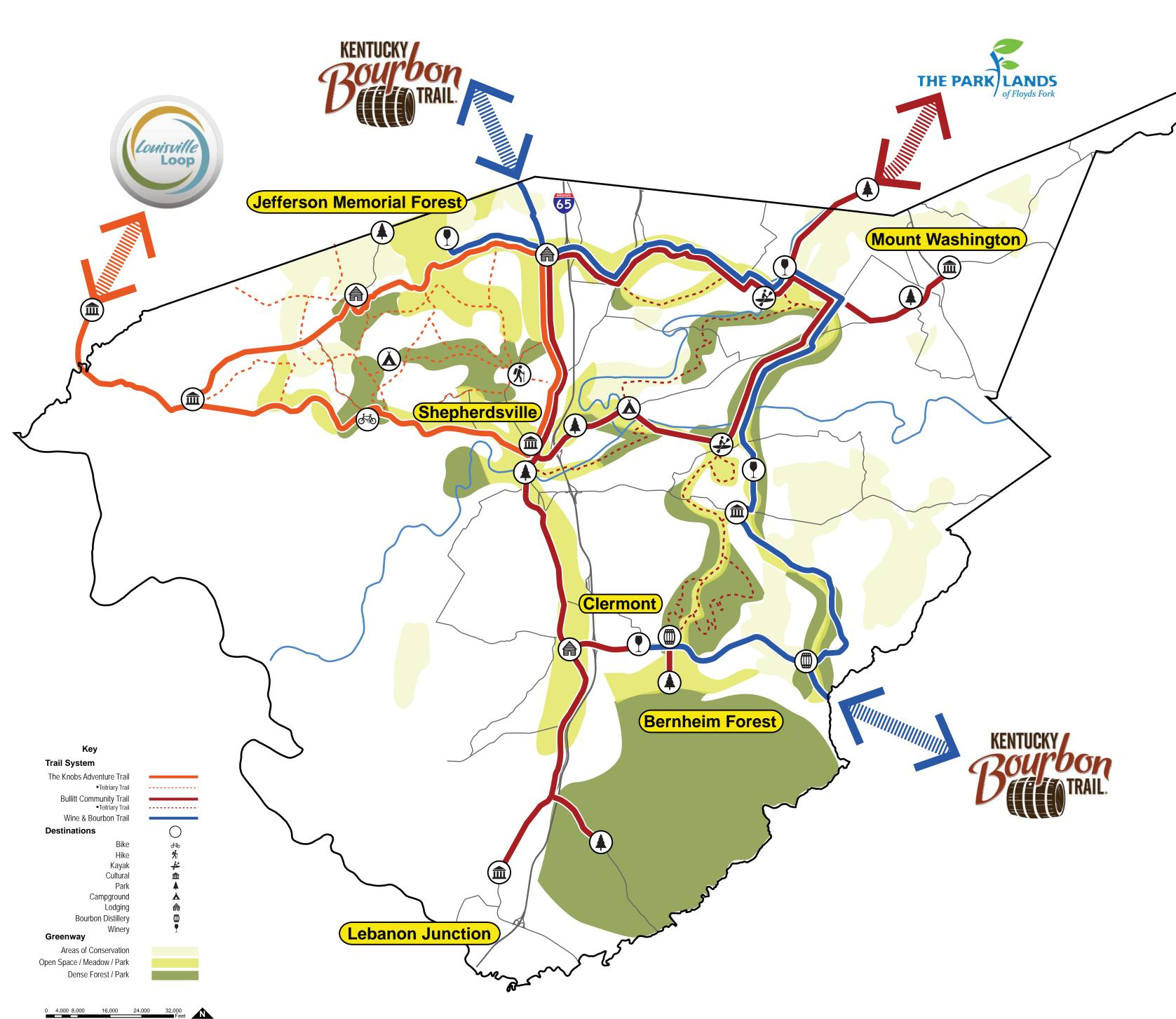
#### **Goals/Objectives**

- Cultural Connections (connection between towns and kev areas) • Wayfinding and branding (how to navigate throughout
- the areas Blueway Connections (utilizing water trails and activities)
  Environmental Conservation (wildlife restoration and
- protection) Recreational Opportunity (areas for athletics and exercise)

#### Concept

Bullitt's Barrel Run is meant to attract tourism for the wineries and distilleries located in Bullitt County. Once people travel along the wine and bourbon trail, they well be consumed with the many different outlets of activity along the trail. Campgrounds and cabin style lodging will entice visitors to stay and invest time into the county which translates into monetary income for the community.



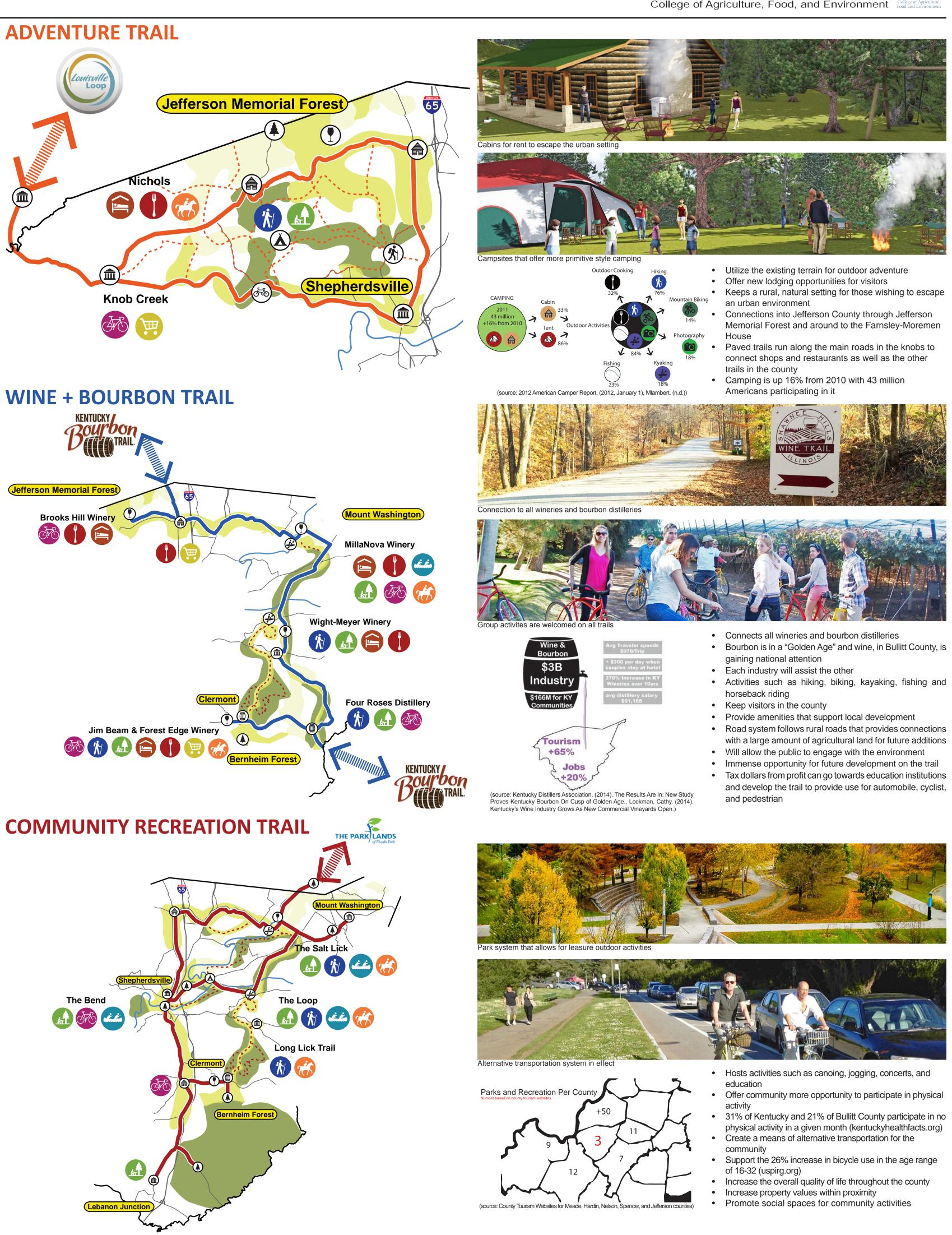


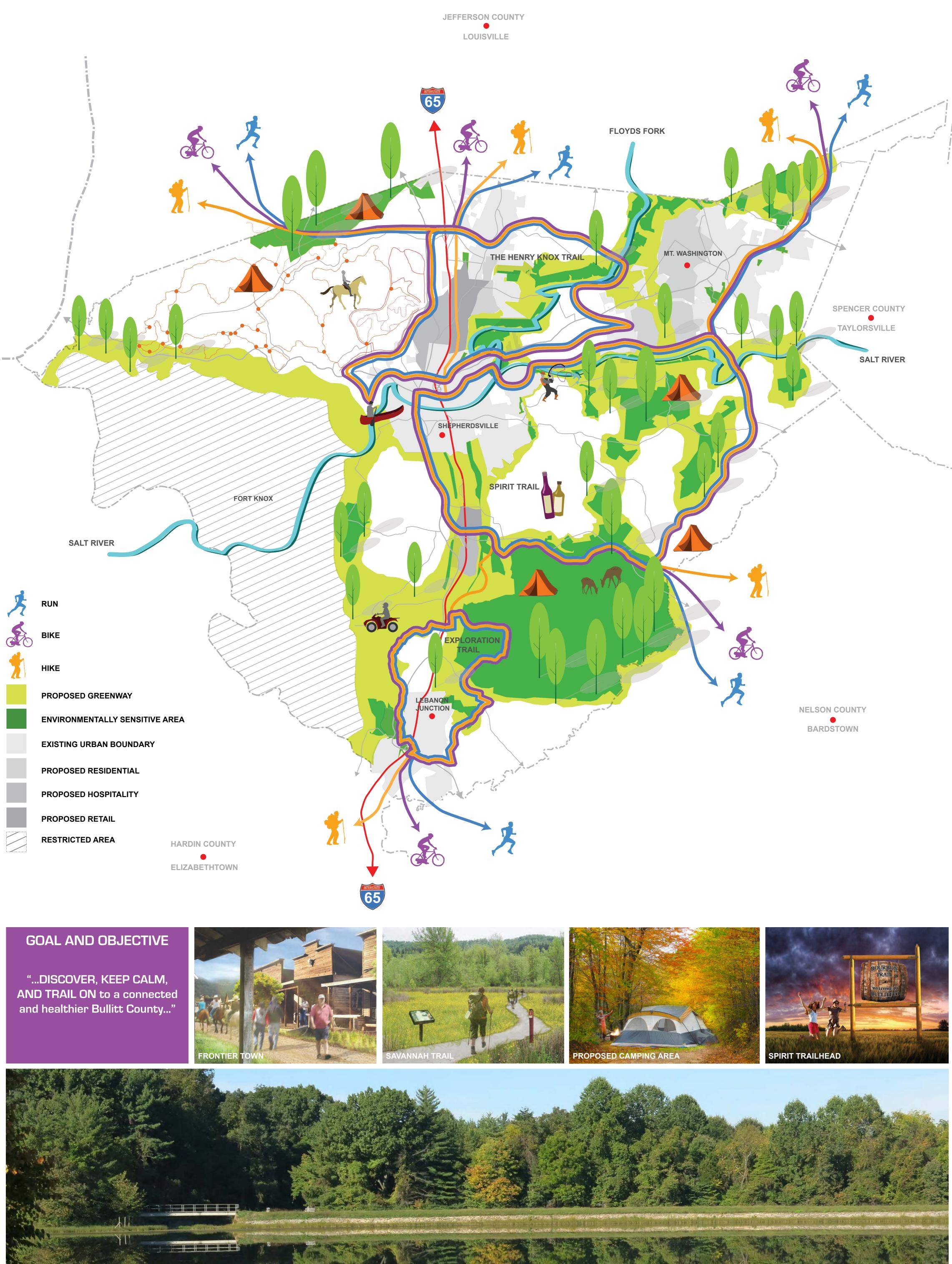
#### Analysis

Our group mapped and labeled the major towns located in Bullitt County and key destination located around those towns. Then, our group proceeded to route trails to connect the town and key destinations using three different trail systems that run along major roads. After mapping out the trails, our group looked into existing forested areas, environmentally sensitive areas, and areas of constraint and how these relate to the trails our group had put in place. After analyzing these areas, our group looked into new spaces along our trails to expand and connect to the existing areas. Then, our group located existing trails or greenways outside of Bullitt County that would be used to connect to Bullitt County's greenway in the future.

#### Master Plan

The master plan is divided into three main trails. The first trail, The Knobs Adventure Trail (orange), located in the northwestern part of Bullitt County, consists of steep terrains and heavily forested areas. One key element of this trail are the camping areas which consist of either tents or log cabins. These camping areas are accessible from the hiking trails that run through the forested areas. There are also paved trails that run along the main roads and help connect shops and restaurants. The second trail, The Community Trail (red), located in the northeast part of Bullitt County, connects community areas such as parks and activities. This area also has a blueway connection utilizing Floyds Fork and the Salt River. The third trail, The Wine and Bourbon Trail (blue), located below the community trail in the eastern part of Bullitt County, connects all the wineries and distilleries in Bullitt County with a vision that will increase tourism for the county.





### **KEEP CALM and TRAIL ON** UNIVERSITY OF KENTUCKY\* **WES GRIFFITH DISCOVER BULLITT COUNTY BOYD O. SEWE** LIZ CLARK College of Agriculture, Food and Environment Department of Landscape Architecture

# FOLLOW ME TO BULLITT COUNTY

CLAYTON PITCOCK | TRAVIS KLONDIKE | QIANHUI MIAO

What gives a place its identity? What values can a greenway bring to the Bullitt County? How can the overall social and ecological quality of Bullitt County be increased? And how can the public desires of health, environment, and culture be fulfilled? With these questions, we identified our goals for developing the overall infrastructure through the design of recreational, educational, and sustainable landscapes. This project seeks comprehensive solutions by analyzing, planning, and incorporating with the county's future development objectives.

Base on the analysis, the design embodies sustainable and low-impact strategies in order to achieve ecological restoration along the greenway. With potential for recreational and educational use, the site can transform into public infrastructure that provides active biking, walking, and playing experiences.

HARDIN

**TO OHIO RIVER** 

**KNOB RUN** 

**KNOB RUN** 





#### SPENCER

🗱 Waterways



Forested Areas

Kayaking

Urban Areas




Propose Greenway

City Boundary





**FLOYDS FORK RIVER TRAIL** 





NINE & BOU

